
Revitalization of Kraslava

Metra Irina Abdallah Eriks



Task


Finding connections to and from the river.


Route along the river within the Krāslava town – mapping the type and quality of the connections.

Functionalities and shortcomings.

Areas near the river and functions.

Expected outcome: situation overview and recommendations for crucial connections and most effective improvements.





Water and DNA of the town but it's hidden

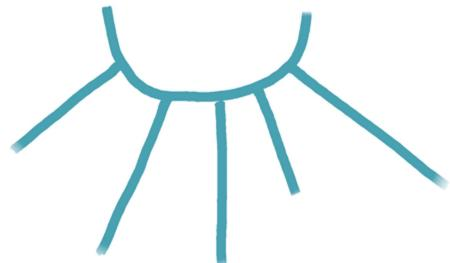
Coat of arms



Rivers on the map



Blue finger principle

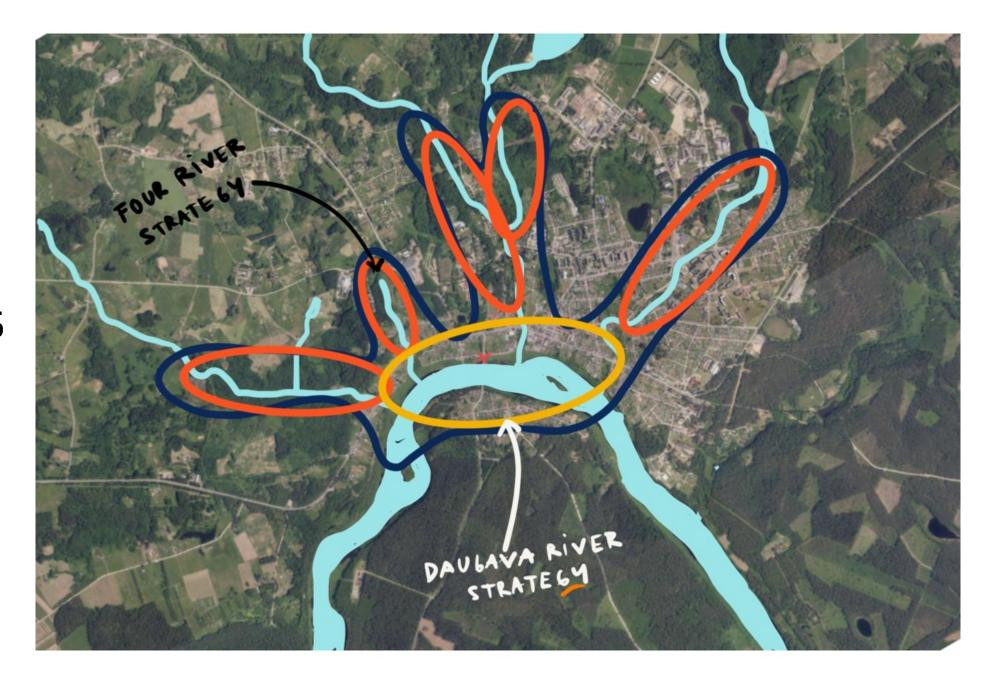






Blue fingers of Kraslava town

Rivers & strategies




5 river strategy












Lazaretnaja	Jāņupīte	Mīlestības avots	Olksna	Florupīte
Residential area Private type river Minimal public access Lively and full with amenities	Central green green structure Pathways Pockets for recreation	Connection between Karnicka kalns and Daugava (potential future promenade)		Green area of the neighbourhood Recreational area (existing) Water collection point
Action: Visible water Clean shoreline	Action Create masterplan developing gathering and community space	Action Extension to connect with Kaplavas street		Action Extending visible and accessible area (grass cutting) Adding benches







Nature – Recreation area connections

Accessible path for fisherman and pedestrians

Promenade along Riga street (Karnicka street – Kaplavas street - Parceltuves street)

Seating areas in zones currently used by locals

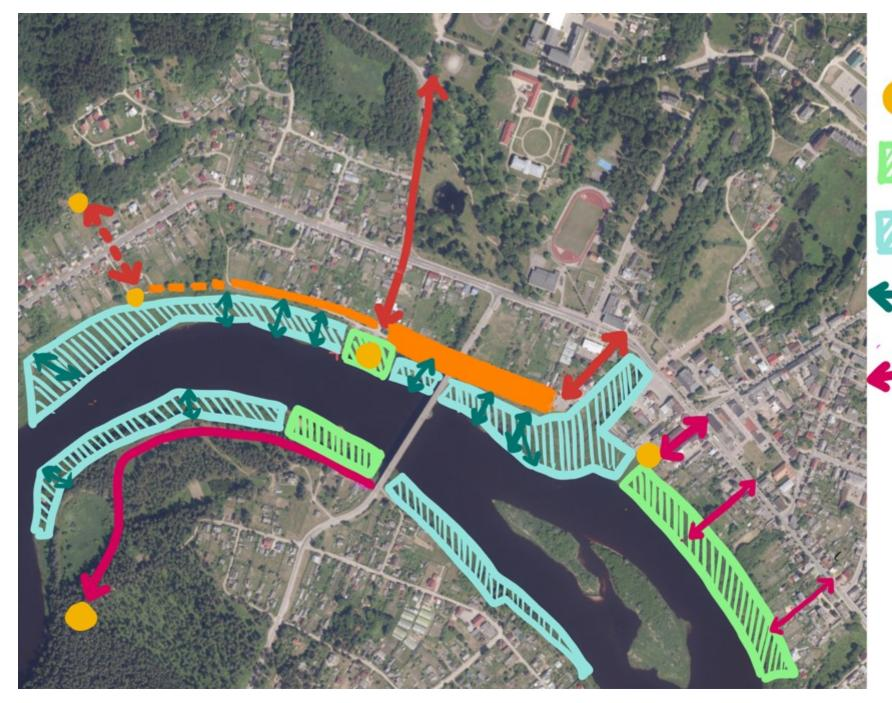
Ostas street parking area improvements











ATTRACTION POINTS

NATURE/ACTIVE EXPERIANCE

NATURE / PASSIVE EXPERIANCE

CONNECTIONS

ACTIVE CONNECTION

Zoning approach for Krāslava waters

- Cleaning up rivers
- Open views and showing the treasure
- Short term Place to admire the water (few benches)

Mid term

- Pathway structure and connections, including promenade
- Guideline development for 5 river strategy and Daugava strategy
- Enhancing public beach and access to waters

Long term

- Total river-town connection
- Ponton bridge / floating platform solutions (respecting water flows)
- Recreational zone development

Let there be place for everyone to admire the water...



